North and East Plans Panel Document Pack

Thursday, 1st June 2023

PowerPoint



NORTH & EAST PLANS PANEL

THURSDAY, 1ST JUNE 2023





APPLICATION:

PROPOSAL: Change of use of land for the siting of 8No. glamping units for holiday use, storage building and ancillary works including a new access road

ADDRESS: Land off Hall Park Road, Walton, Wetherby, LS22

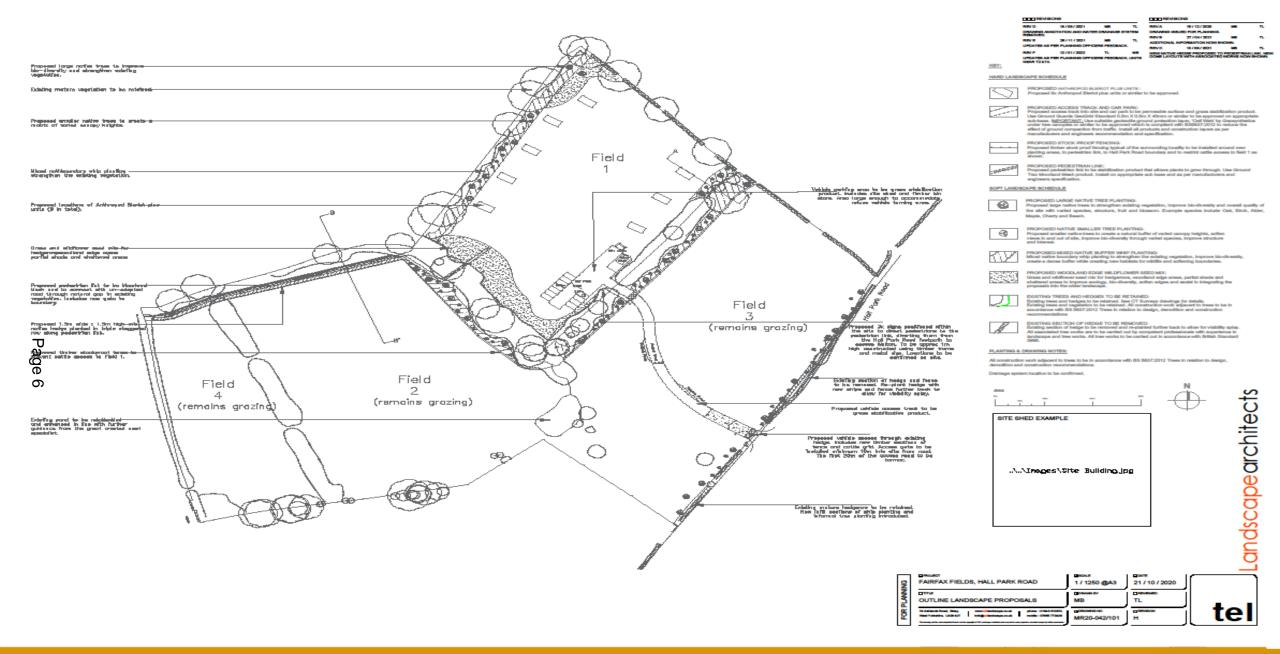








LAND AT HALL PARK ROAD, WALTON 01/12/2021 Site Boundary and Location Plan Rev 1 1:2,500 @ A4






1:50@A4, 1:25@A2

Scale/Sheet Size

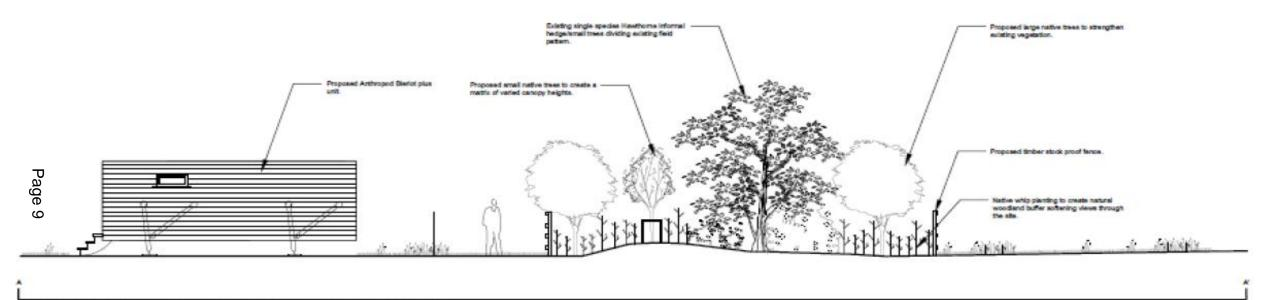
Drawn by

Drawing No.
BPN0070G

Approved

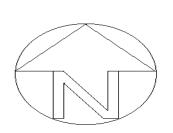












WS Planning 1 Upper Mills View Meltham HD9 5AB 07551 922449

LAND AT HALL PARK ROAD, WALTON

E 12/08/2022
Proposed Layout showing Drainage and
Tree Protection Plan Overlay

E 1:1,000 @ A2

D	R-4793-02	O1 TREE PE	ROTECTION PLAN	
5	Site: Land o	off Hall Pa	rk Road, Walton.	
Paper Size: A1			Scale: 1:500	
		Tree to be retained		
		Tree to be removed		
		Area not protected by fencing.		
		Tree protection fencing		
		ROOT PROTECTION AREA		
		TREE ST	TEM	
1				
	€	Proposed Large Native Tree		
	- A6	Proposed	Smaller Native Tree	





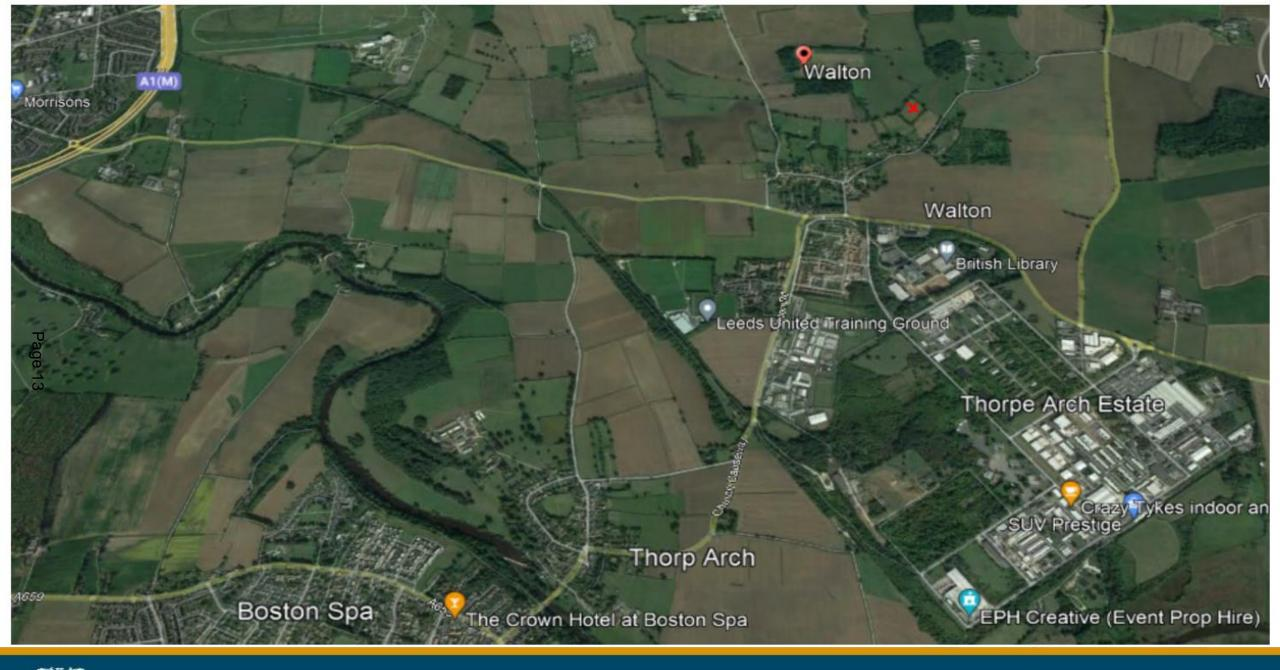
DATE PLAN SCALE

































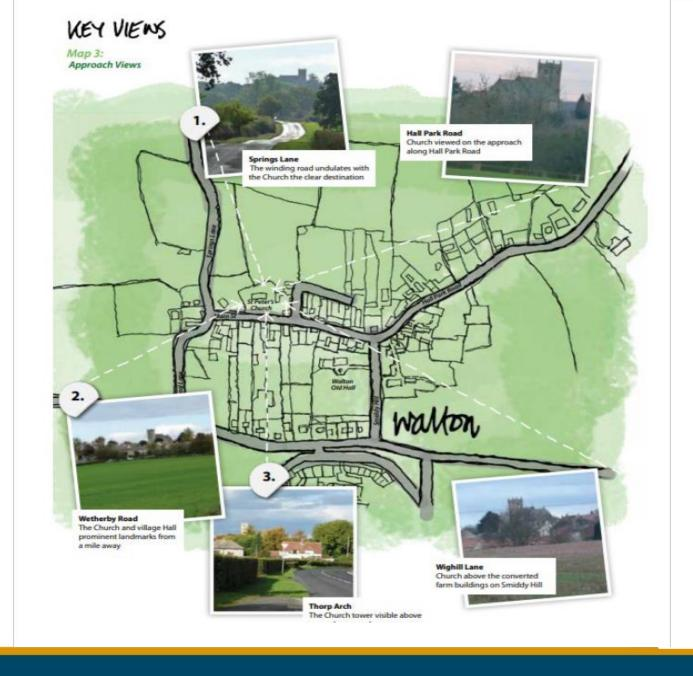




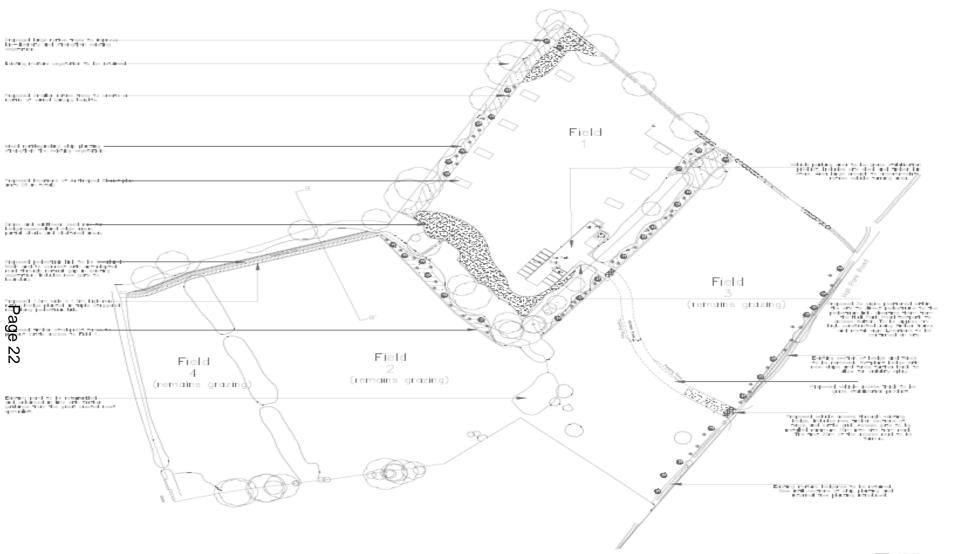












MR20-042/101

tel

OUTLINE LANDSCAPE PROPOSALS

NORTH & EAST PLANS PANEL

THURSDAY, 1ST JUNE 2023





This page is intentionally left blank